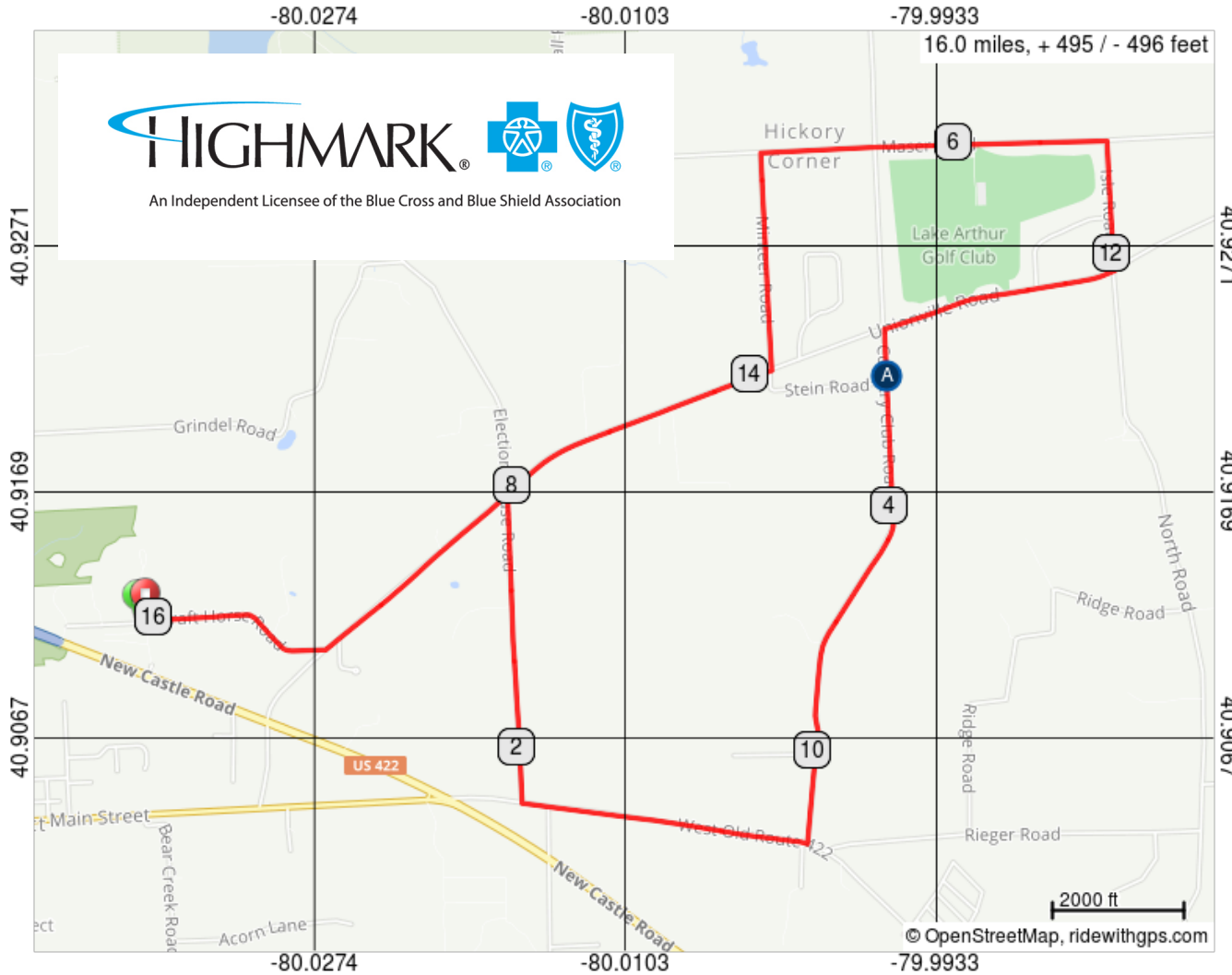


2017 Highmark 15 Mile Route



A. Prospect Athletic Fields










Rest Stops

At 4.4 & 11.1 miles
 Prospect Athletic Fields
 9:00 AM - 1:00 PM













Lost? Need help?
 Call 412-400-6538

Note that this route makes 2 loops before returning to start/finish line




Dist	Prev	Type	Note
0.0	0.0		Start of route
0.0	0.0		Continue onto Draft Horse Rd
0.4	0.4		Continue straight onto Roenigk Ln
0.6	0.2		Slight L onto T397/Unionville Rd
1.3	0.7		R onto Election House Rd
2.2	0.9		L onto W Old Rte 422/T441
3.0	0.8		L onto Country Club Rd
4.4	1.4		Rest Stop 1 - Prospect Athletic Assoc Fields (9:00 AM - 1:00 PM)
4.5	0.1		R onto T397/Unionville Rd
5.2	0.7		L onto Isle Rd/T354
5.6	0.4		L onto Isle Rd/T443

5.6 miles. +175/-193 feet

Dist	Prev	Type	Note
6.6	1.0		L onto Minter Rd/T651
7.2	0.6		R onto T397/Unionville Rd
8.0	0.8		L onto Election House Rd
8.9	0.9		L onto W Old Rte 422/T441
9.7	0.8		L onto Country Club Rd
11.3	1.5		R onto T397/Unionville Rd
12.0	0.7		L onto Isle Rd/T354
12.3	0.4		L onto Isle Rd/T443
13.3	1.0		L onto Minter Rd/T651
13.9	0.6		R onto T397/Unionville Rd
15.5	1.5		Slight R onto Roenigk Ln
15.6	0.2		Continue onto Draft Horse Rd

10.1 miles. +264/-279 feet

Dist	Prev	Type	Note
16.0	0.4		End of route

